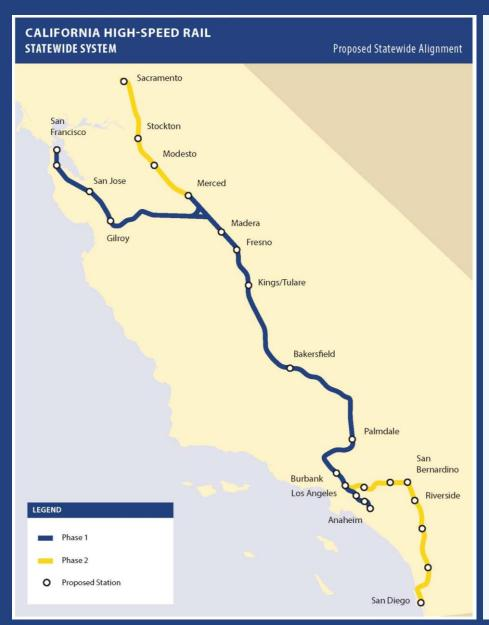


# SAN FRANCISCO TO SAN JOSE PROJECT UPDATE

San Francisco County Transportation Authority Tuesday, April 25, 2017

Ben Tripousis, Northern California Regional Director

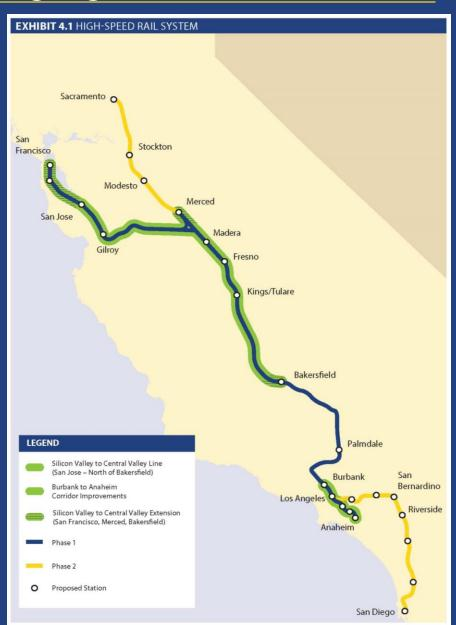
### **HIGH-SPEED RAIL:** Connecting California





### 2016 BUSINESS PLAN: Key Highlights

- Silicon Valley to Central Valley Line
  - » Operational by 2025
- » San Jose-North of Bakersfield
- » \$20.7 Billion Fully Fundable
- Extension to San Francisco, Merced & Bakersfield
- » Operational by 2025
- » Additional \$2.9 Billion
- Phase 1 (San Francisco-LA/Anaheim)
  - » Operational by 2029



### **CONNECTING CALIFORNIA: Northern California**

- Improves Mobility & Upgrades Bay Area Transportation Infrastructure
- Connects Bay Area to Central Valley
- Blended System Along Peninsula
- Multi-Model Transportation Hubs
  - » Transbay Transit Center
  - » Millbrae-SFO
  - » San Jose Diridon Station
  - » Gilroy Station



### THE BLENDED SYSTEM: The State's Investment

- High-Speed Rail:
  - »\$713 Million for Peninsula Corridor Electrification Program
  - \$105 for Positive Train Control
- Transit and Intercity Rail Capital Program:
  - » \$20 Million for Peninsula Corridor Electrification Program



### PROJECT DESCRIPTION

### • Elements of Blended Service:

- » Station Elements
- » Train Storage and Maintenance Facility
- » Safety Improvements
- » Grade Crossing Treatments
- » Track Adjustments
- » Passing Tracks

### THE BLENDED SYSTEM: What it Means

#### Reduced Costs

- Increased Ridership Capacity & Service
  - » Primarily Shared Two-Track System on Caltrain Corridor
- Environmental Benefits:
  - » Improved Regional Air Quality
  - » Reduction of Greenhouse Gas Emissions
- Improved Safety
  - » Positive Train Control
  - » Early Earthquake Warning System
  - » Quad Gates, Fencing & Grade Separations

### **SAN FRANCISCO TO SAN JOSE: Narrowed Alternatives**



#### **Altamont Corridor Alternative (2008)**

- · Impacts to wetlands, waterbodies and the environment
- Strong support from local cities, agencies and organizations

# Highway 101 and I-280 Alternatives (2008)

- · Environmental and socioeconomic impacts
- Lack of connectivity
- · Constructability and cost factors

# Fully grade-separated, four-track system (2011)

- Additional community impacts
- Substantially higher-costs (\$6 billion)
- Substantial construction impacts
- · Legislation (SB 1029)

# New tunnel alignment from Brisbane to Transbay Transit Center\* (2016)

- Construction challenges
- Shift to blended system

#### **Optional Mid-Peninsula Station\* (2016)**

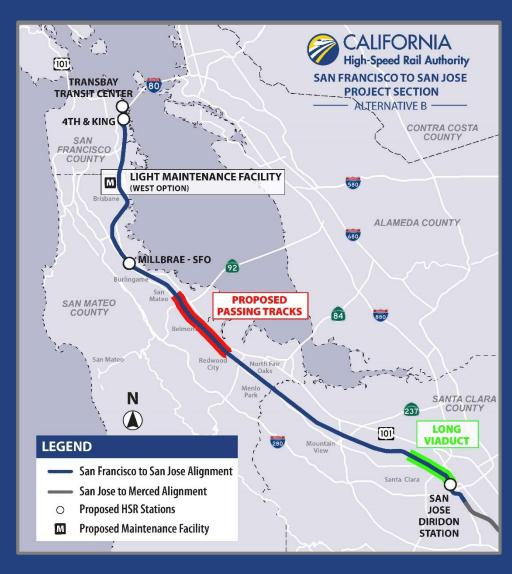
- Ridership analysis
- · Market demand

### **SAN FRANCISCO TO SAN JOSE: Overview**

- 51-Mile Blended Corridor
- Smallest footprint of previously considered alternatives
- » Fewer impacts to landowners
- » Fewer environmental impacts
- Currently evaluating two alternatives
  - » Three Key Project Elements
  - » Common Project Elements
- Stations being studied
  - » San Francisco (4<sup>th</sup> and King)
  - » Millbrae (SFO)
  - » San Jose (Diridon)
- Elements of the alternatives can be "mixed and matched"



### **SAN FRANCISCO TO SAN JOSE: Range of Alternatives**



#### Alternative B

- Light Maintenance Facility –
   Brisbane West
- Additional Passing Tracks
- Aerial Approach to Diridon—Long Viaduct

Elements of the alternatives can be "mixed and matched"

### **SAN FRANCISCO TO SAN JOSE: Common Project Elements**

- Station Modifications and Dedicated Platforms
  - » San Francisco 4th and King
  - » Millbrae
- 110 MPH Speeds
  - » Track modifications are required to support higher speeds

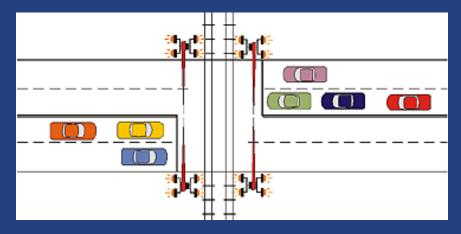


Example of "hold-out

- 4 High-Speed Rail trains and 6 Caltrain trains per hour/per direction in the peak period
- Safety modifications at 41 at-grade roadway crossings
  - » Includes 3 planned grade separation projects 25th, 28th, & 31st Avenues
- Address hold-out rule at Burlingame Broadway and Atherton Caltrain Stations
- Evaluating potential safety modifications at Caltrain-only stations

### **BLENDED SERVICE ELEMENTS**

- Safety Improvements
  - » Perimeter Fencing
  - » Four-Quadrant Gates at At-Grade Crossings
    - Existing one Set of Four-Quadrant Gates at Fair Oaks Lane



- Track Adjustments
  - » Upgrades: Supports Faster Trains
  - » Curve Straightening: Supports Higher Speeds
  - » Relocation: Accommodates Improved Track Geometry

### 4TH AND KING STATION UPDATE

#### Platforms and tracks

» Optimum platform length and location

#### **Station Facilities**

- » Station as destination
- » New station entrance and above track concourse at 5<sup>th</sup> Street
- » Connections to 4<sup>th</sup> and Townsend Caltrain station below grade

#### **Station Access**

- » Bicycle connectivity and safety
- » Transit access
- » Relieve pedestrian congestion
- » Transportation network company facilities



#### Study Area



### SAN FRANCISCO TO SAN JOSE: Stakeholder Engagement



### **Scoping and Open House Meetings**

3 scoping meetings held in Spring 2016 Spring 2017 Open Houses: San Francisco (Wednesday, April 5) Mountain View (Tuesday, April 11), San Mateo (Thursday, April 13)



### **Community Working Groups, CSCG, LPMG**

- » 9 Community Working Group Meetings
  - 3 rounds to date, 82 organizations participating
- » Bi-monthly City/County Staff Coordinating Group Meetings
- » Bi-monthly Local Policy Maker Group Meetings



### **Ongoing Community Activities**

- » Multi-faceted, multi-language, multi-community approach
- » Over 150 meetings, presentations and briefings since 2016

### SAN FRANCISCO TO SAN JOSE: Outreach Update

#### April Open Houses

- Wednesday, April 5 San Francisco
- Tuesday, April 11 Mountain View
- Thursday, April 13 City of San Mateo

#### Community Working Groups

» Meet in late January/early February

#### Recent Outreach Activities

- » Briefings to Elected Officials
  - Millbrae City Council Presentation
  - Federal and State Legislative Briefing
- » Briefings to Business and Community Groups
  - San Francisco Chamber of Commerce
  - Little Hollywood Neighbors (San Francisco)
  - Friendly Acres Neighborhood Association (Redwood City)
  - Bayview Hill Neighborhood Association (San Francisco)
  - Redwood City/San Mateo Chamber of Commerce
  - Old Quad Residents Association (City of Santa Clara)





### **SAN FRANCISCO TO SAN JOSE: Milestone Schedule\***

#### **Spring 2016**

Project Definition

#### Spring 2017

Design & Technical Analysis Station Footprint Outreach

#### **Summer 2017**

Identify
Preferred
Alternative
Board
Concurrence
Outreach

#### Fall 2017

Release Draft
Environmental
Document
Outreach
Public Hearing

#### 2018

Final
Environmental
Document/
Record of
Decision

### THANK YOU & STAY INVOLVED

Ben Tripousis, Northern California Regional Director ben.tripousis@hsr.ca.gov

Morgan Galli, Northern California Outreach Manager morgan.galli@hsr.ca.gov

Helpline: 1-800-435-8670

Email: san.francisco\_san.jose@hsr.ca.gov

Northern California Regional Office California High-Speed Rail Authority 100 Paseo De San Antonio, Suite 206 San Jose, CA 95113

www.hsr.ca.gov



instagram.com/cahsra



facebook.com/CaliforniaHighSpeedRail



twitter.com/cahsra



youtube.com/user/CAHighSpeedRail